# **GeoSemantic Resource Alignment Service**

Peishi Jiang, Mostafa Elag and Praveen Kumar Department of Civil and Environmental Engineering, College of Engineering, University of Illinois at Urbana-Champaign

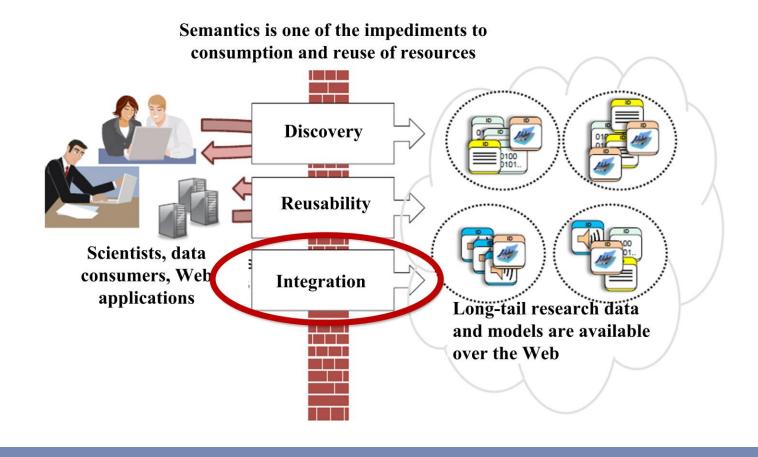
### Introduction

Development of integrated Geoscience system increasingly requires the coupling of multidisciplinary models and integration between data and models. Many Geoscience communities have adopted an approach of disseminating their resources (models and data) over the web, which are known as Model as a Service (MaaS) and Data as a Service (DaaS). These resources can be easily (re)used, accessed, and extended. While there has been a notable increase in advancing the coupling of models and integration of models and data over the web, there has been less work on creating tools to allow their semantic consistency over the web. To address this need, we have designed a metadata-agnostic Web service for the geoscience communities named the Resource Alignment Service (*RAS*) in order to ensure the semantic consistency between the quantities exchanged between resources. RAS is one of the services that are provided by the Geosemantics framework, which aims to overcome the semantic heterogeneity among long-tail models and data collections. Here we (i) introduce the Semantically-Enabled Modeling (SEM) approach, (ii) present the design of RAS, (iii) demonstrate RAS application for semantic coupling of models and integration of models and data. To demonstrate the capabilities of RAS, first we create a workflow of heterogeneous collection of data and models. Then, we show how RAS can seamlessly align the semantics of quantities exchanged between these resources.

# **Research Challenge**

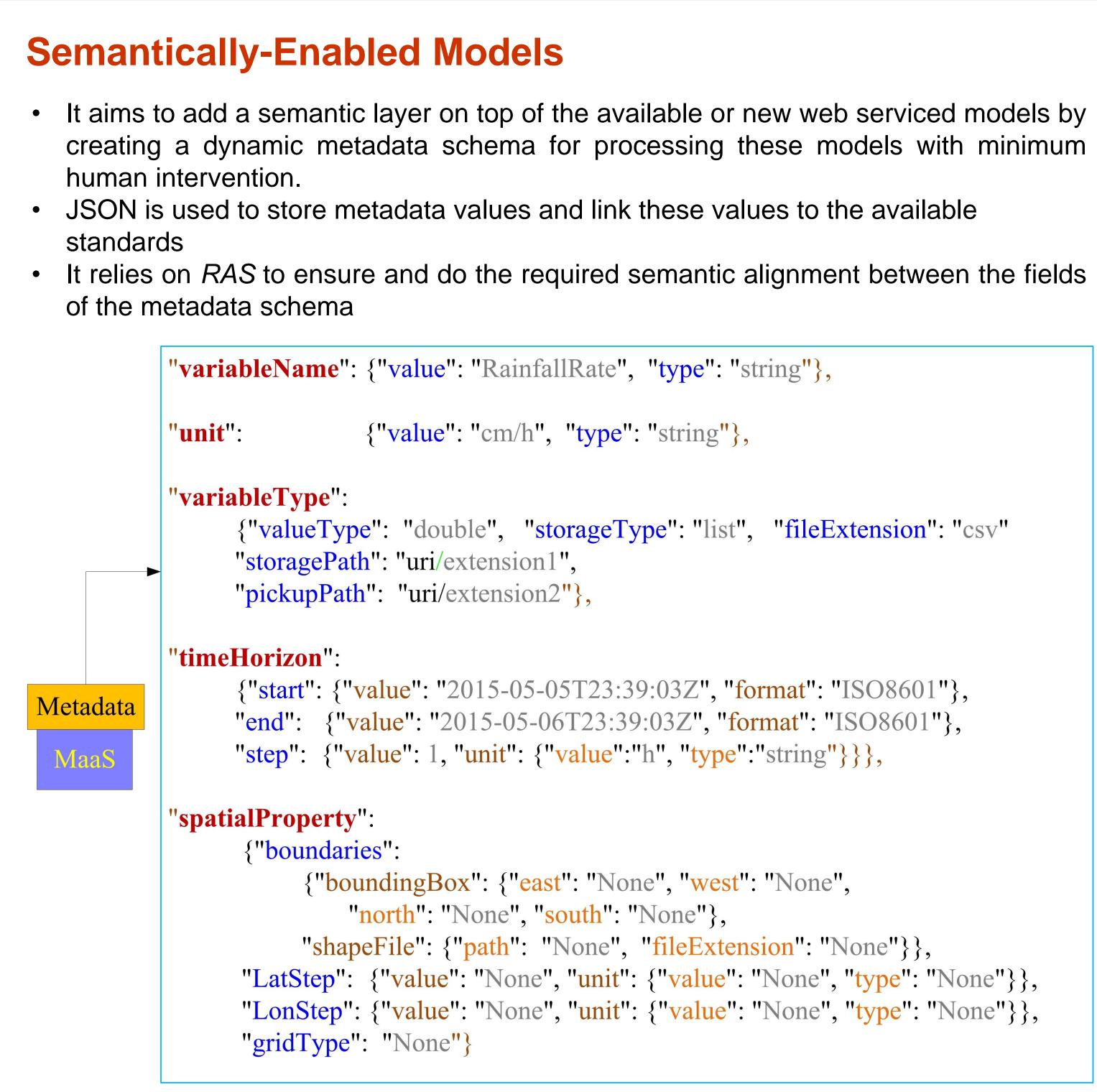
Ensure the semantic consistency of the quantities that are exchanging between geoscience web resources. Semantic consistency requires includes:

- semantic mediation between variable names
- Conversion of mismatched units
- Temporal alignment of resources time horizon
- Spatial alignment of resources spatial attributes



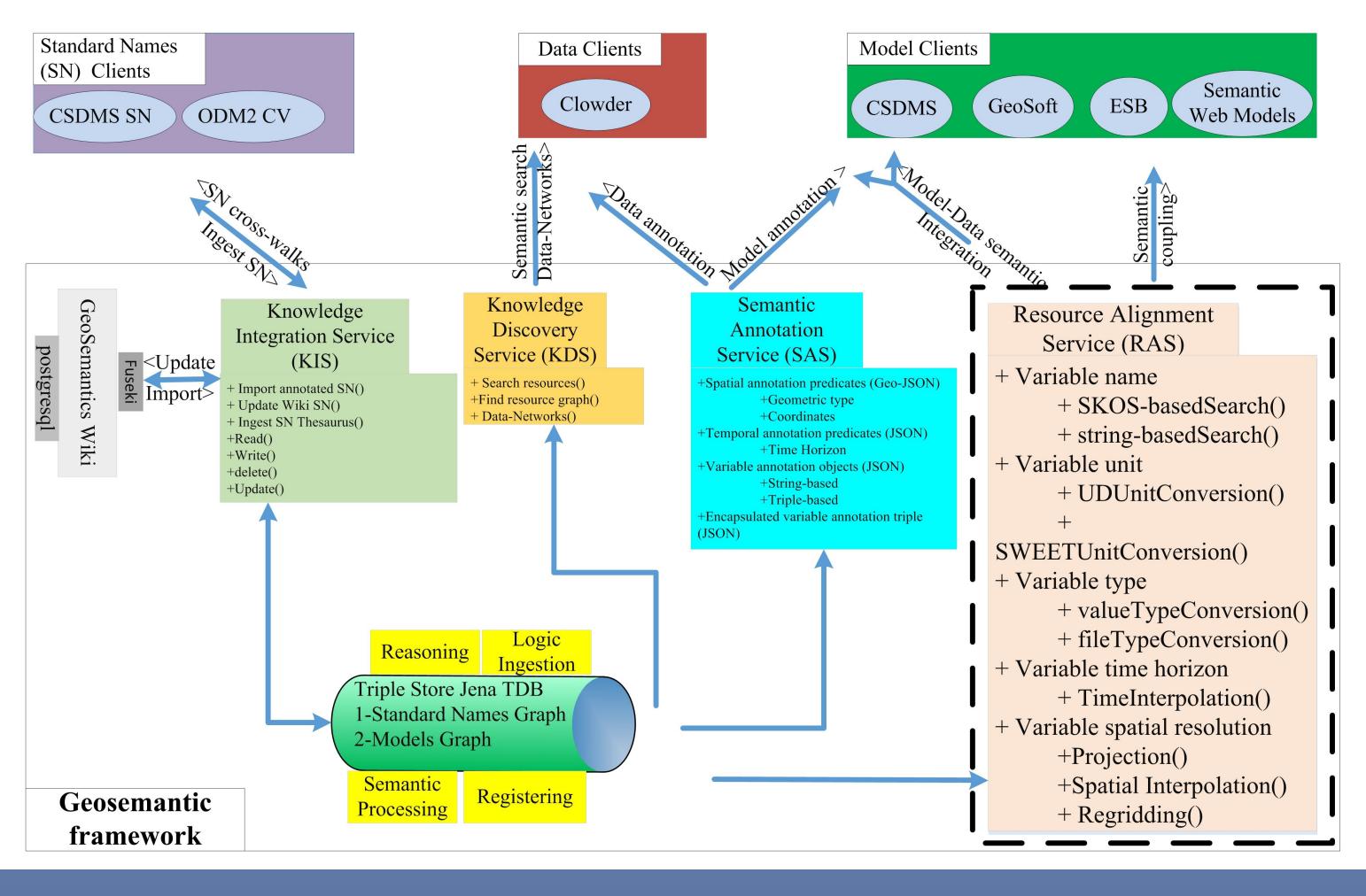
## Acknowledgments

The authors wish to acknowledge the auspice of NSF Grant Council (Award Number 1440229) for the support of this study. The gratitude is also extended to Luigi Marini and Rui Liu from NCSA at UIUC for their help and comments in constructing the service.



## **GeoSemantic Framework**

GeoSemantic framework is an ongoing project that aims to integrate heterogeneous model and data by reducing their semantic misalignment. Resource Alignment Service (*RAS*) is one of these services.







# **RAS** Architecture and Functionality

### Architecutre

Playframework (Scala): Being used for constructing RAS web service

> Jena: Being used for sparqling the data graph

# Functionality

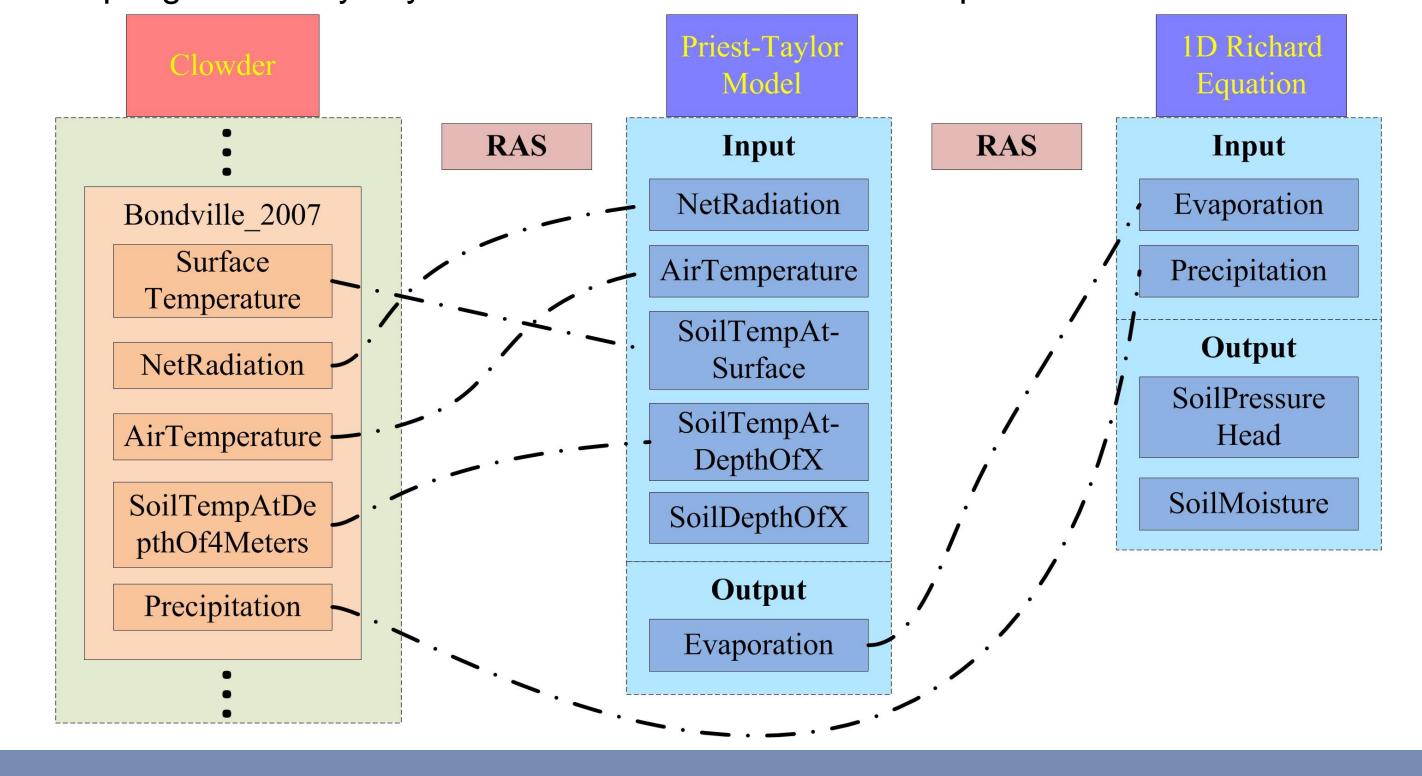
Resource Alignment Service

Data/Model G<sub>source</sub> RAS ---- Semantic Model G<sub>target</sub>

# **RAS Example Applications**

**Application 1:** Data-model integration: DaaS $\rightarrow$  MaaS Integration of data coming from Clowder with PyWPS-serviced Priestley Taylor model

**Application 2**: Model-model integration: DaaS $\rightarrow$  MaaS $\rightarrow$ MaaS: Integration of data from Cloweder with with PyWPS-serviced Priestley Taylor and coupling of Priestly Taylor model with the 1D Richard equation model



# **Summary and Future Work**

*RAS* is developed to (through HTTP request)  $\succ$  check the misalignment of two variables in terms of their attributes, conduct a proper conversion  $\succ$  return back the aligned result. The future work will be focused on completing the application of RAS on the integration of both DasS and MaaS.



